Redistricting 2021: How to Map a Changing Georgia





Fair Districts GA August Town Hall

September 27, 2021



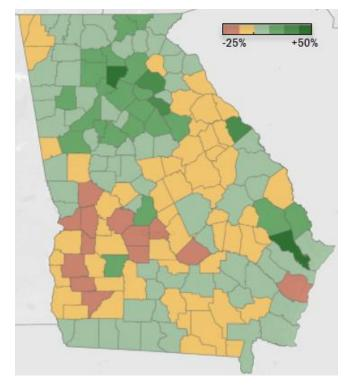


2020 Georgia Census: Shift from Rural to Urban



Georgia is:

- Larger
- Urban
- Growing in new places
- Shrinking or stagnating in the rural areas



Percentage Population change from 2010

3

2020 Georgia Census: Georgia Grows More Diverse





Georgia is:

More Diverse:

• White: -1%

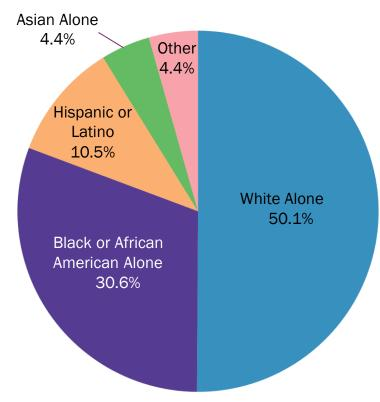
Black: +15%

Hispanic: +32%

Asian: +53%

Multiracial: +139%

2020 Census



9/22/2021 4

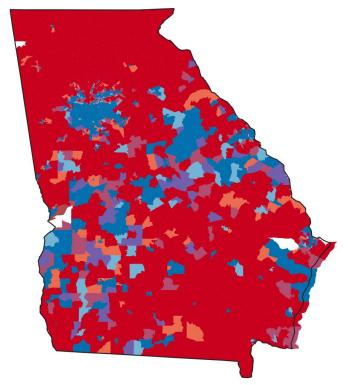
Georgia 2011 vs. 2020: Polarized, But Now a Swing State

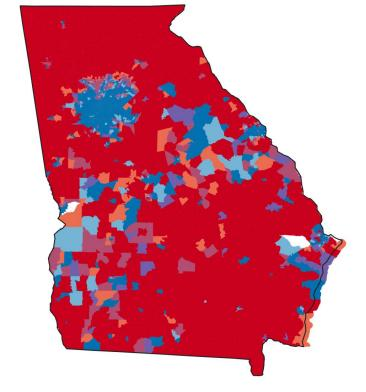




2012 Presidential Election (R+3.3%)

2020 Presidential Election (D+0.2%)











What Do We Mean By Fair Maps?





Respect voters' political preferences

- Reflect the natural political preferences of voters distributed across the state
- Allow for competition

Reflect Georgia's diversity

- Provide sufficient majority-minority districts / comply with the Voting Rights Act
- Preserve minority opportunity / influence districts

Honor communities of interest

Fair Districts GA / Princeton Gerrymandering Project Partnership





Provide independent, non-partisan benchmarks / fairness tests to show what to expect in a fair map

Previously: Phase 1

20-year history

- Last 2 redistricting cycles
- Mid-cycle redistricting

Today: Phase 2

Benchmarks / fairness tests

- Based on 2020 census
- This fall: Evaluation of proposed maps

	Partisan balance	Competitive districts	Minority representation
State House	?	?	?
State Senate	?	?	?
Congress	?	?	?

Fairness Benchmarks Using Statistical Simulations





Princeton Gerrymandering Project Analysis

Create one million simulated maps for each chamber: State House, State Senate and Congress

- Use 2020 Census redistricting data
- Comply with state law and the federal Voting Rights Act
- Incorporate Georgia General Assembly redistricting guidelines

Fairness Benchmarks Using PGP Statistical Simulations





For each district in each simulated map, measure minority and partisan representation

Partisan representation:

What is the *partisan lean* using the average of three recent statewide elections? How many districts are considered competitive?

Minority representation:

What are the demographics of the voting-age population? How many districts are considered majority-minority?

Since the collection of 1 million simulated maps per chamber was created using Georgia's redistricting criteria, fairly-drawn maps should fall within the range of these measurements

)/22/2021

State Senate 2011 vs. 2021:

Partisan Representation, Expected Range

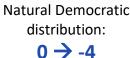


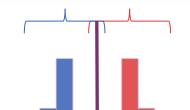


>98% of simulated maps would have produced

24 - 28

Democratic districts in 2018-21 elections





Natural Republican distribution:

$$0 \rightarrow +4$$

>98% of simulated maps would have produced

28 - 32

GOP districts in 2018-21 elections

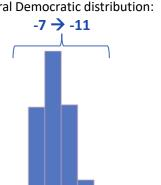
Natural Democratic distribution:

2011


>98% of simulated maps would have produced

17 - 21

Democratic districts in 2012 election



Natural Republican distribution:



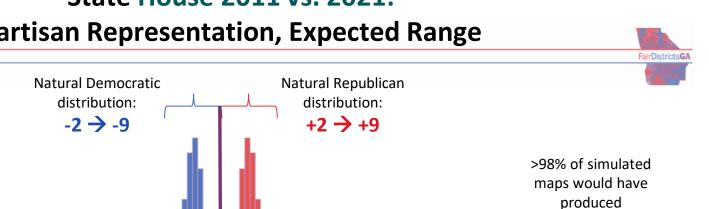
>98% of simulated maps would have produced

35 - 39

GOP districts in 2012 election

State House 2011 vs. 2021:

Partisan Representation, Expected Range



produced 81 - 88

2021

>98% of simulated


maps would have

Democratic districts in 2018-21 elections

2011

>98% of simulated

maps would have



60 65

70


75

80 85

produced 61 - 70

Democratic districts in 2012 election





maps would have produced 110 - 119

>98% of simulated

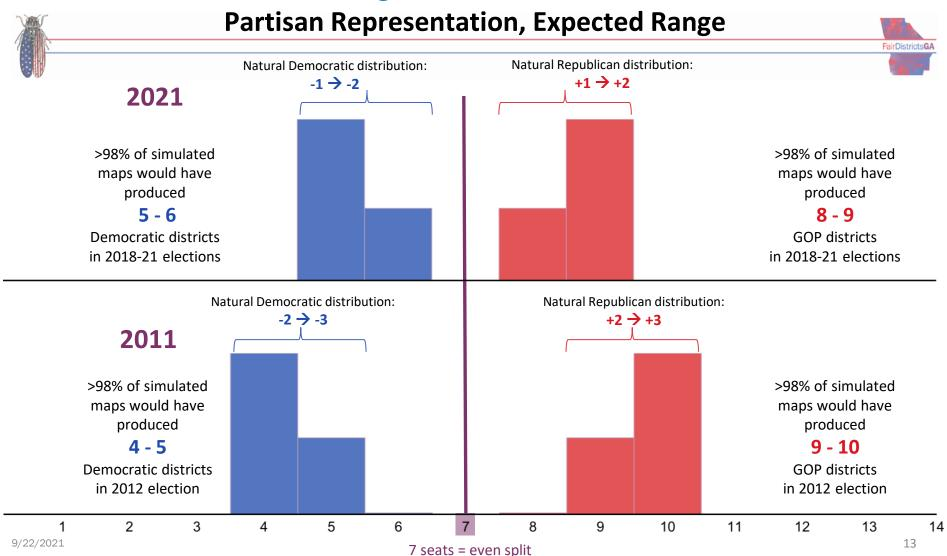
92 - 99

GOP districts in 2018-21 elections

> **GOP** districts in 2012 election

95 100 105 110 115 120 125 130 135 140 145 150 155 160 165 170 175 180

Congress 2011 vs. 2021:

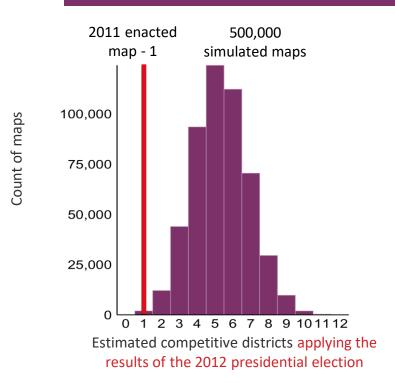


State Senate: Competitive Districts, Expected Results

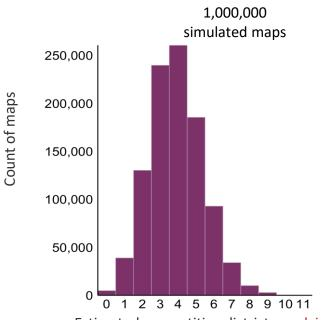




2011 competitive districts: >98% of simulated maps have 2-9



2021 competitive districts: 98% of simulated maps have 1-7



Estimated competitive districts applying an average of three elections (2018-21)

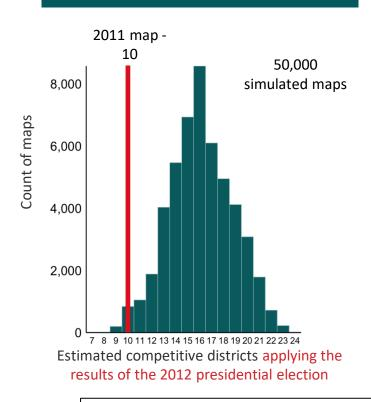
State House: Competitive Districts, Expected Results

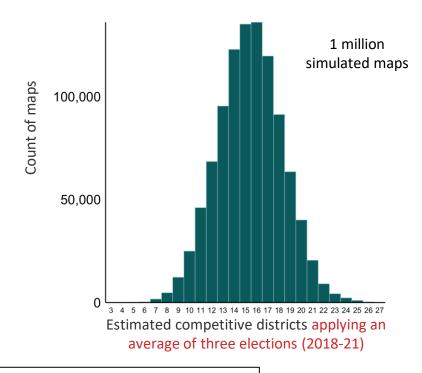




2011 competitive districts: >98% of simulated maps have 10-22

2021 competitive districts: >98% of simulated maps have 9-22





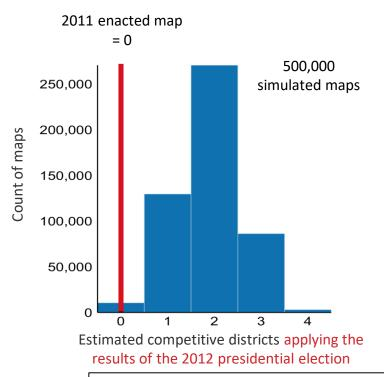
Congress Competitive Districts, Expected Results

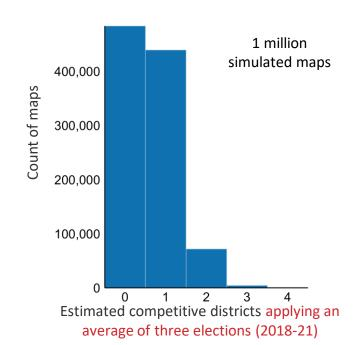




2011 competitive districts: >98% of simulated maps have 0-3

2012 competitive districts: >98% of simulated maps have 0-3





Source: PGP simulation using 2010/2020 census and 2012/2018-21 SoS election data

State Senate: Black Representation





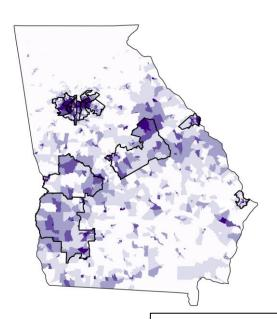
2011

VRA-Protected Opportunity Districts

• 15 Black-majority districts (shown on map)

Influence Districts (37% – 50% BVAP)

- 0 Black influence districts
- >98% of simulated maps have 0 5



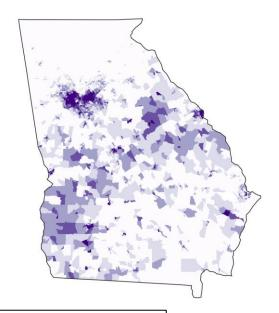
2021

VRA-Protected Opportunity Districts

 Simulations found maps with 16 Black-majority districts, so at least 16 districts are indicated

Influence Districts (37% – 50% BVAP)

>98% of simulated maps have 0 - 3



State Senate 2021: Minority Representation





All Minorities Coalition Districts	Black Opportunity Districts Influence Districts	Hispanic Influence Districts	<u>Asian</u>

We may also see:

- Significant number of districts with minority coalitions
- Districts with 37-50% Hispanic voters

State House 2021: Black Representation





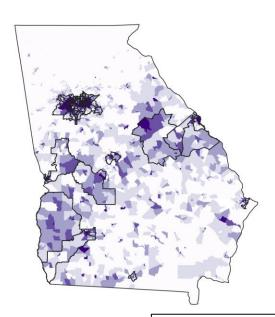
2011

VRA-Protected Opportunity Districts

• 47 Black-majority districts (shown on map)

Influence Districts (37% – 50% BVAP)

- 8 Black influence districts
- >98% of simulated maps have 2 9



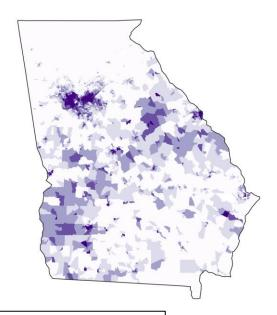
2021

VRA-Protected Opportunity Districts

 Simulations found maps with 48 Black-majority districts, so at least 48 districts are indicated

Influence Districts (37% – 50% BVAP)

>98% of simulated maps have 3 - 11



19

State House 2021: Minority Representation





All Minorities	Black	Hispanic	Asian
Coalition Districts	Opportunity Districts Influence Districts	Opportunity Districts Influence Districts	Influence Districts

We may also see:

- Significant number of districts with minority coalitions
- For the first time, at least one majority-Hispanic district appears possible
- Districts with 37-50% Hispanic voters
- Districts with 37-50% Asian voters

Congress 2021: Black Representation





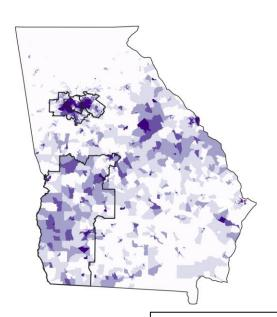
2011

VRA-Protected Opportunity Districts

• 4 Black-majority districts (shown on map)

Influence Districts (37% – 50% BVAP)

- 1 Black influence district
- >98% of simulated maps have 0 1



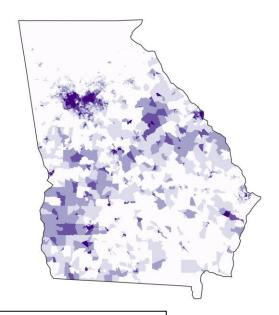
2021

VRA-Protected Opportunity Districts

 Simulations found maps with 4 Black-majority districts, so at least 4 districts are indicated

Influence Districts (37% – 50% BVAP)

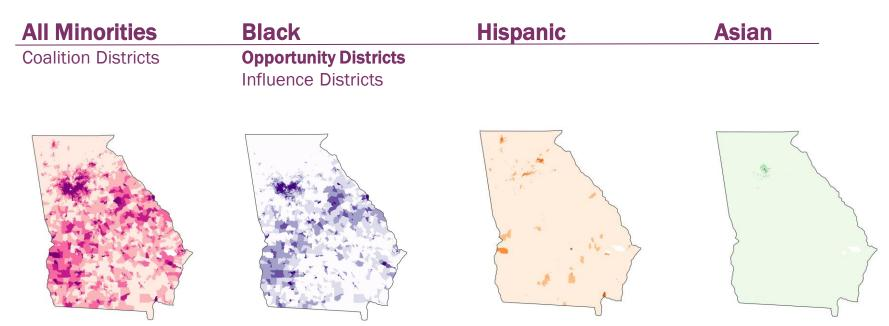
>98% of simulated maps have 0 - 1



Congress 2021: Minority Representation







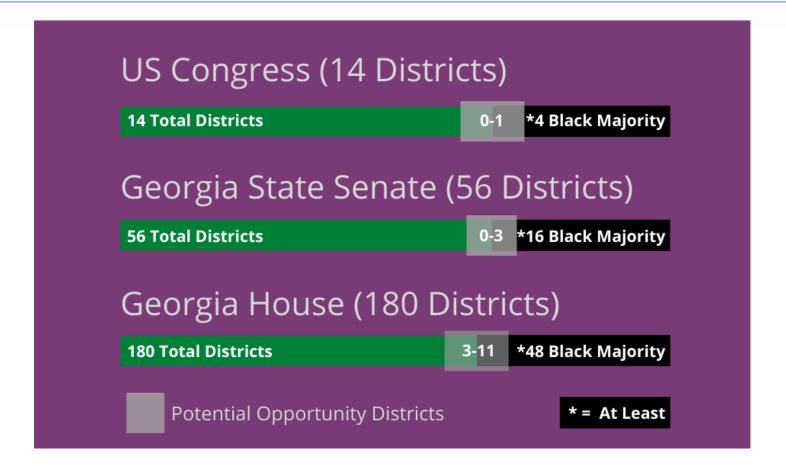
We expect to see a significant number of districts with minority coalitions

• A majority of simulated maps show 5 majority-minority districts

Senate, House and Congressional Benchmark Comparison



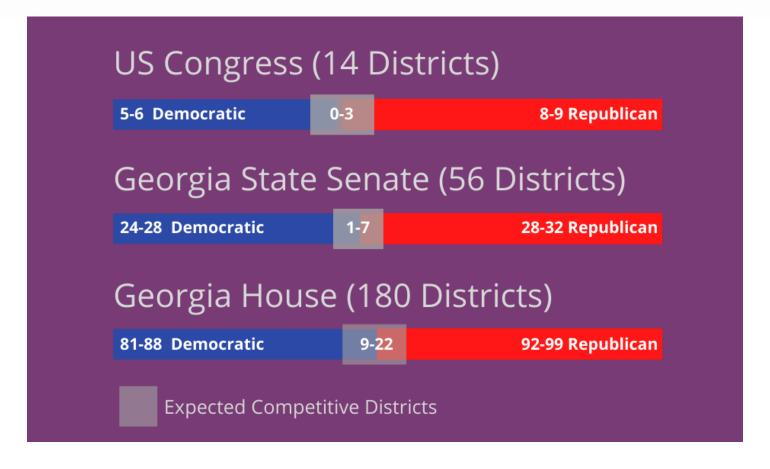




Senate, House and Congressional Benchmark Comparison







9/22/2021 Source: PGP simulation 24





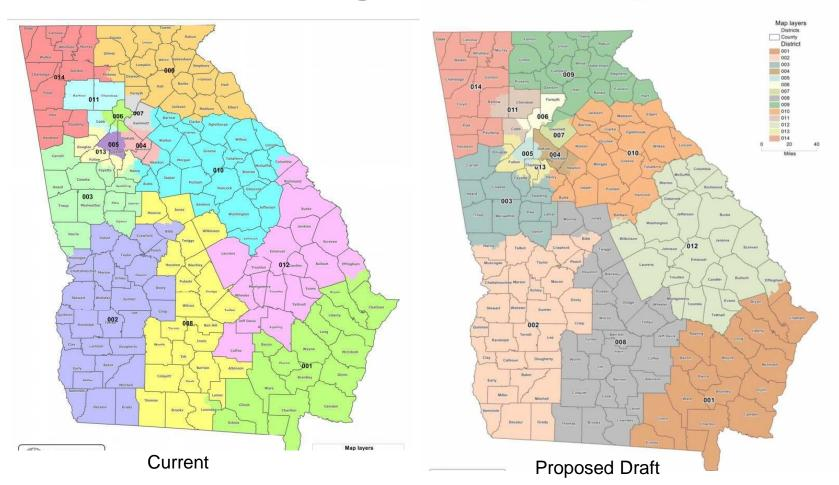
Thank you







Breaking News!! Draft Congressional Map



U.S. Freedom To Vote Act – S.2747

For Congressional redistricting only

- Bans partisan gerrymandering
- Bans mid-decade redistricting
- Adds new protections for minority districts (VRA+)
- Codifies communities of interest
- Allows lawsuits in Federal Court (overturns Rucho)
- Applies to Georgia's 2021 Congressional plan

Calendar No. 125

117TH CONGRESS
1ST SESSION S. 2747

To expand Americans' access to the ballot box and reduce the influence of big money in politics, and for other purposes.

IN THE SENATE OF THE UNITED STATES

SEPTEMBER 14, 2021

Ms. Klobuchar (for herself, Mr. Kaine, Mr. King, Mr. Manchin, Mr. Merkley, Mr. Padilla, Mr. Tester, and Mr. Warnock) introduced the following bill; which was read the first time



Call/write/tweet your Senator and Representative!



Join the ACTION TEAM





Join at: fairdistrictsga.org/action-team





Upcoming



FAIR DISTRICTS GA OCTOBER TOWN HALL OCTOBER 25, 7PM



Register at https://www.mobilize.us/mobilize/event/400371/